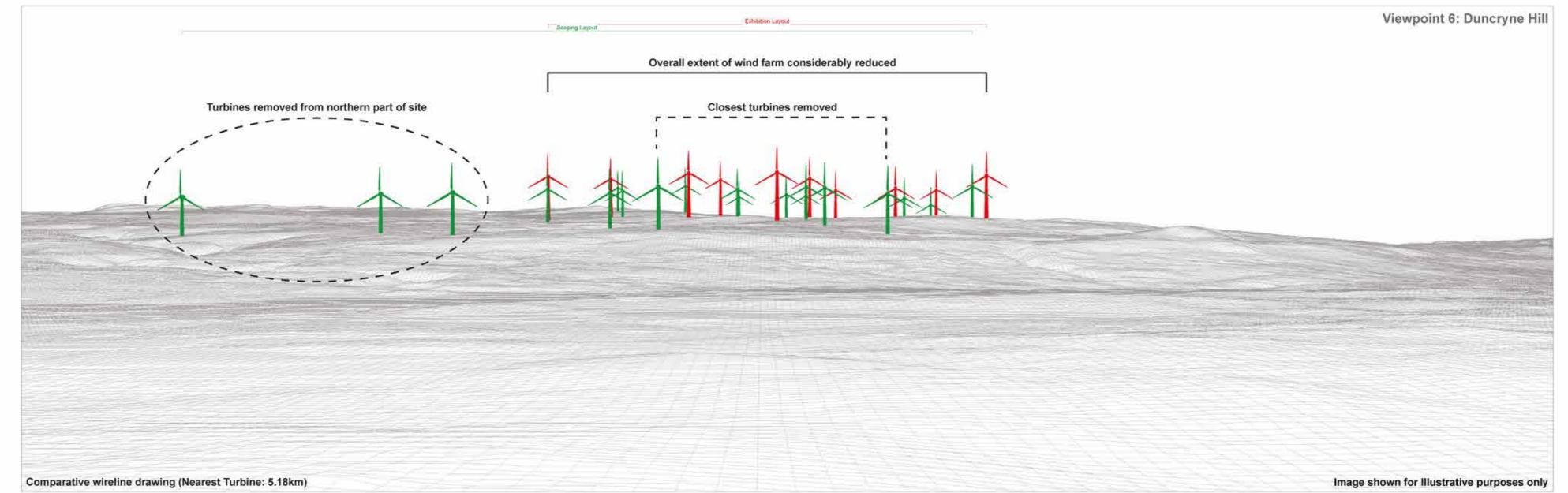
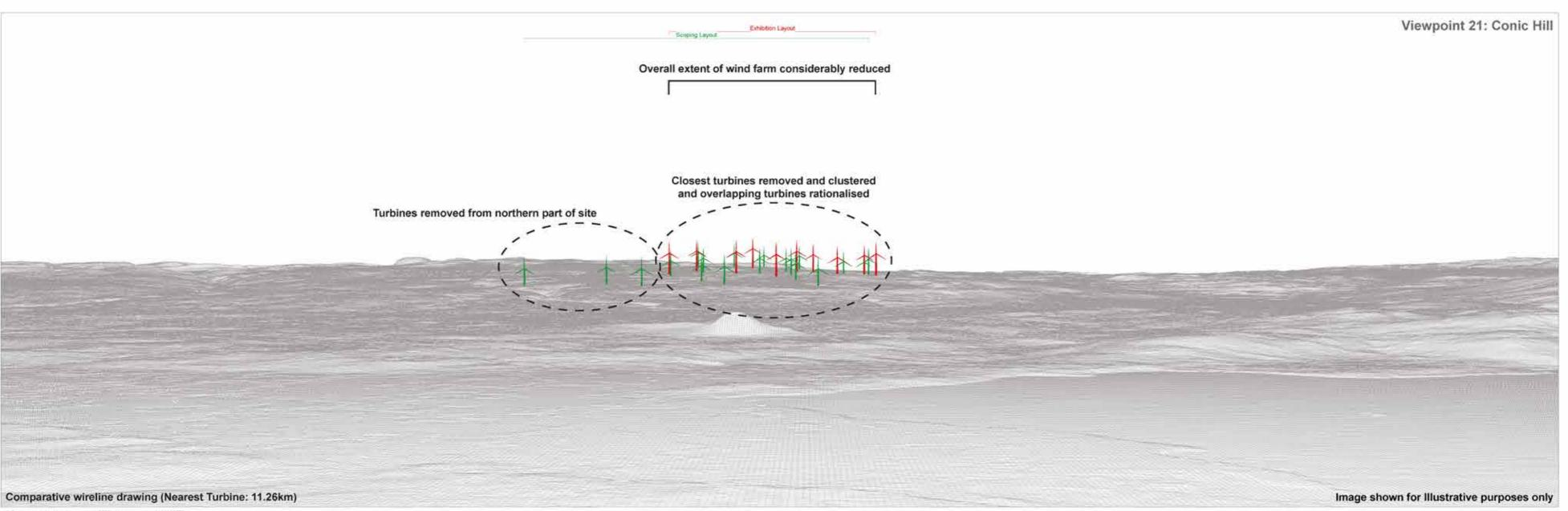
VALE OF LEVEN WIND FARM PROPOSAL



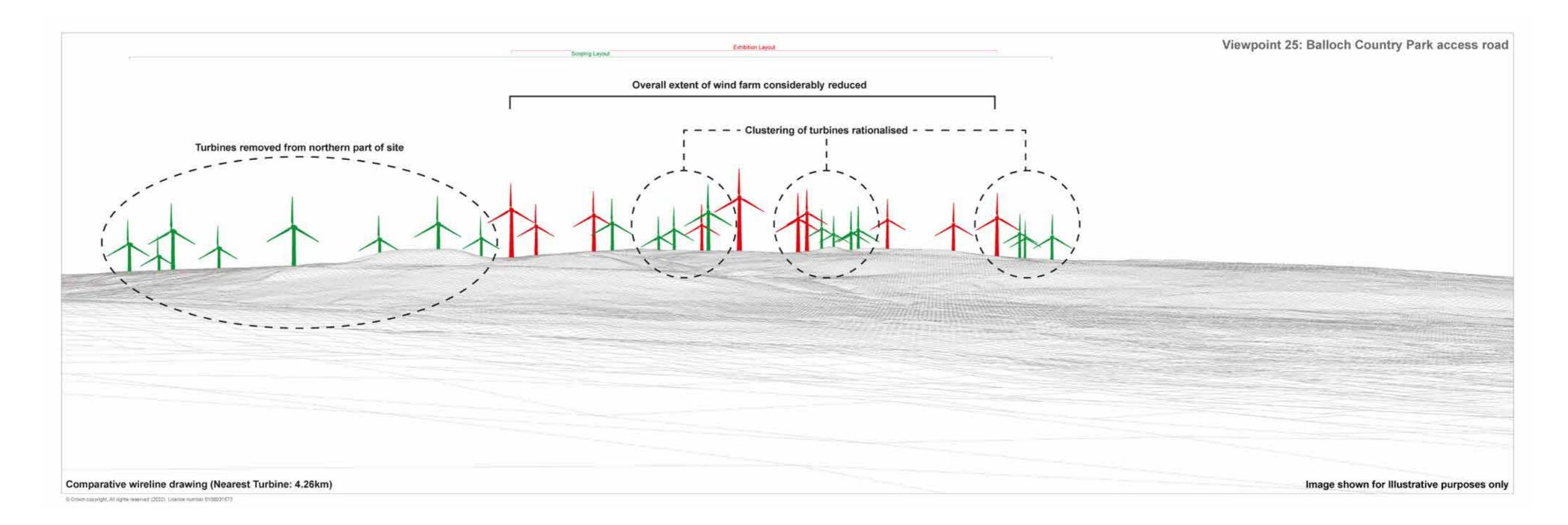
Comparison of scoping layout with current layout



III Crown copyright, All rights reserved (2022). Licence number 0100031673



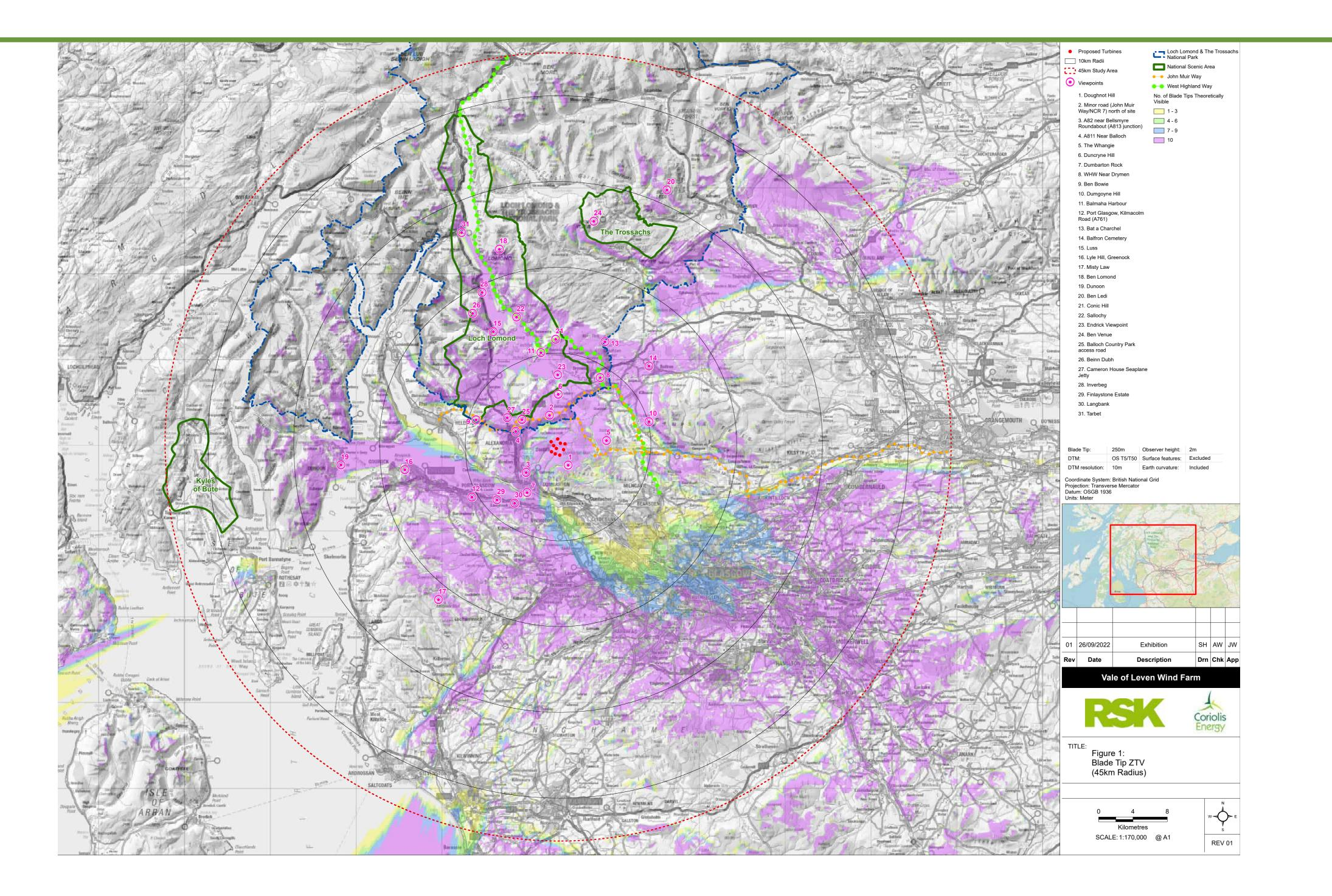
III Crown copyright, All rights reserved (2022). Licence number 0100031677



These wirelines are for exhibition purposes only and have not been presented to conform fully to SNH or THC visualisation standards. Final visualisations included in the Environmental Impact Assessment Report (EIA Report) that would accompany any application for consent will meet appropriate standards and guidance. Please stand at arm's length from the visualisation presented to gain the best impression.

VALE OF LEVEN WIND FARM PROPOSAL





The Zone of Theoretical Visibility

The ZTV also shows the boundary of the Loch Lomond and the Trossachs National Park, the West Highland Way (WHW), the John Muir Way walking route, and the three National Scenic Areas that lie within the 45km Study Area.

8

VALE OF LEVEN WIND FARM PROPOSAL



Visualisations



Viewpoint 4: A811 near Balloch



Viewpoint 6: Duncryne Hill

These wirelines are for exhibition purposes only and have not been presented to conform fully to SNH or THC visualisation standards. Final visualisations included in the Environmental Impact Assessment Report (EIA Report) that would accompany any application for consent will meet appropriate standards and guidance. Please stand at arm's length from the visualisation presented to gain the best impression.

9